


Bantry Bay 1911



Bishopscourt - Table Mountain



Bishopscourt Cottage 1900



Blouberg 1955




Bantry Bay



Bishopscourt Cottage 1900



Bishopscourt Cottage 1900



Bloubergstrand - Batavia Rd



Bloubergstrand - Big Bay 1900



Bloubergstrand - Big Bay with wreck 2



Bloubergstrand - Cafe Blouberg




Bloubergstrand - Muisnes



Bloubergstrand - Big Bay from Klein Baai



Bloubergstrand - Big Bay with wreck




Bloubergstrand - Cafe Blouberg




Bloubergstrand - On the Rocks 1900



Bloubergstrand - Table Mountain view



Bloubergstrand – Mr Stadler in front of Ons Huisie



Camps Bay – child study




Bloubergstrand aerial view 1947




Camps Bay – 2 gun battery



Camps Bay



Camps Bay - from beach




Camps Bay - Pagoda




Camps Bay - Roundhouse 1910



Camps Bay 1900




Camps Bay beach



Camps Bay - Rotanda



Camps Bay - Victoria Rd




Camps Bay - Tram Kloofnek 1903



Cape Town - Van Riebeeck Square 1880



Cape Town - Adderley St 1887



Cape Town - Adderley St 1896



Cape Town - 1st Railway 1890



Cape Town - Adderley St 1895



Cape Town - Adderley St 1905




Cape Town - Adderley St 1910



Cape Town - Adderley St Grand Hotel Garlicks



Cape Town - Chiapinni St 1898




Cape Town - Chiapinni St 1905




Cape Town - Adderley St North 1902




Cape Town - Chiapinni St 1902



Cape Town - Chiapinni St 1906



Cape Town - Chiapinni St Harbour



Cape Town - Coffee Lane



Cape Town - DR Church Bree St



Cape Town - Church Square 1880



Cape Town - Adderley St corner



Cape Town - DR Church Roggebaai



Cape Town - from Lions Head




Cape Town - from Signal Hill 1900



Cape Town - Greenmarket Square 1870



Cape Town - Hanover St



Cape Town - from Signal Hill



Cape Town - Gardens



Cape Town - Greenmarket Square



Cape Town - Kloofnek from Lions Head



Cape Town - Kloofnek Signal Hill



Cape Town - Longmarket St 1910



Cape Town - Kloofnek



Cape Town - Molteno Reservoir



Cape Town - Loop St 1906



Cape Town - Malay Quarter



Cape Town - Post Cart



Cape Town - Roeland St 1900



Cape Town - Roggebaai 1900



Cape Town - St Georges St 1869



Cape Town - Riebeek Square




Cape Town - Roggebaai 1900



Cape Town - Roggebaai 1910



Cape Town - St Georges St 1895



Cape Town - St Georges St 1904



Cape Town - Strand St 1875



Cape Town - Upper Orange St



Cape Town - Wale St 1912




Cape Town - Wale St



Cape Town Harbour - Anglo Boer Camp 1900



Cape Town Harbour - Ardencraig



Cape Town Harbour - Embarkation



Cape Town Harbour – Entrance to Victoria
Basin



Cape Town Harbour - Mail ship leaving



Cape Town Harbour - Coaling Jetty 1871



Cape Town Harbour – entrance to dry dock




Cape Town Harbour - fishing boats



Cape Town Harbour - Old Pier




Cape Town Harbour -



Cape Town Harbour -



Cape Town Harbour -



Cape Town Harbour -




Cape Town Harbour -



Cape Town Harbour -



Cape Town Harbour -



Cape Town Harbour -



Cape Town Harbour 1895



Cape Town Harbour



Claremont - Main Rd



Claremont - Station




Cape Town Harbour 1902



Claremont - Heatherton Rd



Claremont - Main Rd 1904



Clifton - beach with horse carriage 1910




Clifton - beaches 1900



Clifton - second house Kloof Rd




Clifton - beaches 1930



Green Point 1895




Clifton – first house Kloof Rd 1875



Clifton – first house 1900



Green Point



Green Point 1905



Constantia - Alphen Wine Cellar 1900



Constantia - Grape picker's men



Constantia - Groot Constantia Wine Cellar



Constantia – Spaanschemat River Rd 1898




Constantia - Grape picker's women



Constantia - Grape picked



Constantia - Scotch cart



Constantia – view from Constantia Nek



Fish Hoek - beach



Hermanus - Harbour



Hermanus – Sir William Hoy's catch



Hermanus 3



Fish Hoek - de Villiers homestead



Hermanus - road to Hermanus



Hermanus 1



Hermanus – fishing beach



Hermanus - Kleinmond from Hermanus



Houtbay - Eastern shore



Houtbay - South shore 1900



Houtbay valley



Houtbay - Block House 1900



Houtbay - Northern shore 1905



Houtbay - valley from Llandudno



Llandudno



Industry – Bakery Oven



Industry - Mil Interior



Kalk Bay – fish market



Kalk Bay – Road to Kalk Bay



Industry - Cobbler



Kalk Bay - beach 1899



Kalk Bay



Kalk Bay – village 1875



Kalk Bay – village 1915



Kalk Bay



Muizenberg - Station 1900



Muizenberg - road to Kalk Bay



Kalk Bay - village 1926



Muizenberg - beach girls playing



Muizenberg – to Kalk Bay



Muizenberg



Lakeside



Mowbray - Lime Kiln



Newlands - Ohlsson's Cape Breweries 1900



Newlands - Groote Schuur bench



Mowbray - Horse-drawn cart 1900



Mowbray - Lime Kiln 2



Newlands - Forrester's Hotel Newlands Ave




Newlands - Liesbeeck River



Newlands – looking towards Table Mountain




Newlands - Protea Ave



Newlands – residential area from Newlands rugby field



People - School children



Robertson - Church St



Transportation - Cape cart and mules



Rondebosch - Camp Ground 1900



Rondebosch – Devils peak from Lansdowne Rd



Rondebosch - Main Rd 1905



Rondebosch - Main Rd St Paul's Church




Rondebosch Common



Rondebosch – Looking out over Rondebosch




Rondebosch - Main Rd Old



Rondebosch - Camp Ground 1900



Salt River windmill



Sea Point - Kloof Rd and Lions Head 1900



Sea Point - Victoria Rd 1900



Sailing Ship - Macquarie



Sea Point - Kloof Rd 1898



Simonstown 1912



Simonstown - beach



Table Mountain 1900



Woodstock - Quarry



Woodstock beach – passengers disembarking



Table Mountain - Devils Peak



Table Mountain – from Tableview



Woodstock - Seaside village



Woodstock beach - Sanatorium 1890



Woodstock beach



Wynberg - Church St 1



Wynberg - Cottage



Wynberg - Glebe Cottage Waterloo Green 1885



Wynberg - Alfred hotel in distance



Wynberg - Church St



Wynberg - Durban Rd 1910



Wynberg - Main Rd 1900



Wynberg – Woolfe St



Yzerfontein - travel scene



Gordonsbay - Boarding house



Gordonsbay - beach boats




Wynberg - Herschel Walk



Zeekoei Vlei



Gordonsbay-Boarding house 2



Gordonsbay - beach



Gordonsbay



Stellenbosch - Fleurbaat



Stellenbosch - Schoongezicht



Stellenbosch – Dorp St



Stellenbosch – Alexander St coachman's cottage



Stellenbosch - Lanzerac



Stellenbosch - Bonfoior Aan-den-Weg